- 5:00 P.M. Call To Order Large Conference Room Hardin County Courthouse
- 2. Roll Call
- 3. Approval Of Agenda
- 4. Approval Of Minutes From Last Meeting

Documents:

### MINUTES FROM 04-25-2019 BOA MEETING FINAL.PDF

5. Set Public Hearing Date To Review And Act On The Request Of USCOC Of Greater Iowa, LLC For A Special Permit

Set Public Hearing Date to Review and Act on the Request of USCOC of Greater Iowa, LLC for a Special Permit to Construct a 150' Monopole Construction Telecommunications Tower. Located: NW1/4, NW1/4, Section 14, Buckeye Township

VIEW MAP OF LOCATION

Documents:

### US CELLULAR COND USE PERMIT APP.PDF

- 6. Other Business
- 7. Adjournment



JESSICA SHERIDAN | ZONING ADMINISTRATOR

1215 EDGINGTON AVE

ELDORA, IA 50627

641.849.7372

JSHERIDAN@HARDINCOUNTYIA.GOV

## Hardin County Board of Adjustment Thursday, April 25, 2019 6:00 PM, Hardin County Engineer's Office

### **Meeting Minutes**

6:03 PM - Meeting called to order.

Roll Call: Leslie Raisch, Deb Crosser, James Sweeney, and Ben Speck were present. Roger Sutton was absent.

Bette Dossman of Contract Land Staff, LLC, Mark Buschkamp of Iowa Falls Economic Development, and Josh Odom of E.On Climate and Renewables were also present.

Agenda approval: James made a motion to approve the agenda, Ben seconded, motion passed.

**Minutes approval:** James made a motion to approve the minutes from the last meeting (3/28/19), Ben seconded, motion passed.

### 6:04 PM - Opened Public Hearing

Vice-Chair Les Raisch opened the public hearing (Chair Roger Sutton was absent).

**Public Hearing**: The proposed meteorological tower will be 197 feet tall, it will be orange and white, and it will only be up for two to three years and then removed. The question was asked last meeting if the tower could have a light at the top, as it is somewhat near the Radcliffe airport. Josh Odom (applicant) confirmed that the company will install a red flashing light that will be on at night. There will not be a daytime light. The Board found this acceptable.

### 6:06 PM - Closed Public Hearing

James made a motion to close the public hearing, Deb seconded, motion passed.

**Decision on application:** James made a motion to approve the conditional use permit with the requirement of a nighttime red flashing light, Deb seconded, motion passed.

Other business: None.

Adjournment: James made a motion to adjourn the meeting, Deb seconded, motion passed.

6:08 PM - Meeting adjourned.

# First American Site Acquisition, Inc.

JULIE SHEBEK 2124 Larry Drive N.E. Cedar Rapids, IA 52402 Phone: 319-721-0411

May 15, 2019

Hardin County Attn: Jessica Sheridan, Zoning Administrator 1215 Edgington Avenue, Suite #5 Eldora, Iowa 50627

Ms. Sheridan,

This letter is written to request approval for a Conditional Use Permit to allow USCOC of Greater Iowa, LLC to construct a 150' monopole telecommunication tower on the corner of 180<sup>th</sup> Street and County Highway S27, Buckeye, Iowa. The leased land is owned by George G. Fagg Heirs, LLC.

The proposed tower is needed to improve coverage on Highway 20 and to improve coverage to Buckeye and residential areas to the north.

I understand this request must go before the Board of Adjustment for approval. Please consider this letter as part of the Conditional Use Permit application.

If there are any questions, please contact me at 319-721-0411.

Sincerely,

Julie A. Shebek

First American Site Acquisition, Inc.

On behalf of USCOC of Greater Iowa, LLC

Julie A. Shebek

paid 0k# 4340

## HARDIN COUNTY ZONING Application for Special Permit

Fee: \$75.00

Application is hereby made by:	USCOC of Greater lowa, LLC
	4201 River Center Crt NE, C.R. 1A 52402
Describe operation or installation	Construct 150 monopole telecommunication
On the following described parcel:	DW/4 of the DW/4 of Bange 22
Leasing!	
Leasing! Lot or tract area 100 × 100' Height of structure 150 feet	Average width of lot
Dimensions from right of uny or lot li	14e
Front 119 feet; Rear 160+	_ feet; Side 8   _ feet; Side 150 + feet
The undersigned applicant certifies under oath and under the penalties of perjury that the foregoing information is true and correct.	
	Stringer La Shibek, First Arpencon S
	2 Viner L. Shibik, First Argencon S. Lon behalf of USCOC of Greater. Agent Print Form
	Pantroin
Office Use Only  Permit is granted to proceed in accordance with information shown on this application and receipt of \$ fee is acknowledged.	
Date approved:	
	Hardin County Zoning Administrator

<sup>\*</sup>Show a sketch of tract or lot on Form No. 2, with dimensions, proposed buildings, yards, etc.\*

All fees are non-refundable.

Zoned District: Agriculture

Proposed Tower will be a galvanized gray in color

Proposed Tower Height: 150' monopole telecommunication tower

### Setbacks:

North – 119' South – 150'+ East – 150' + West – 81'

Abandonment: USCOC of Greater Iowa, LLC agrees to comply that in the event the tower is not in use for a period of 180 days, the tower shall be deemed abandoned. USCOC of Greater Iowa, LLC will then have 180 days to reactivate the use of the tower, transfer the tower to another operator, or dismantle and remove the tower.

#### LEASE PARCEL

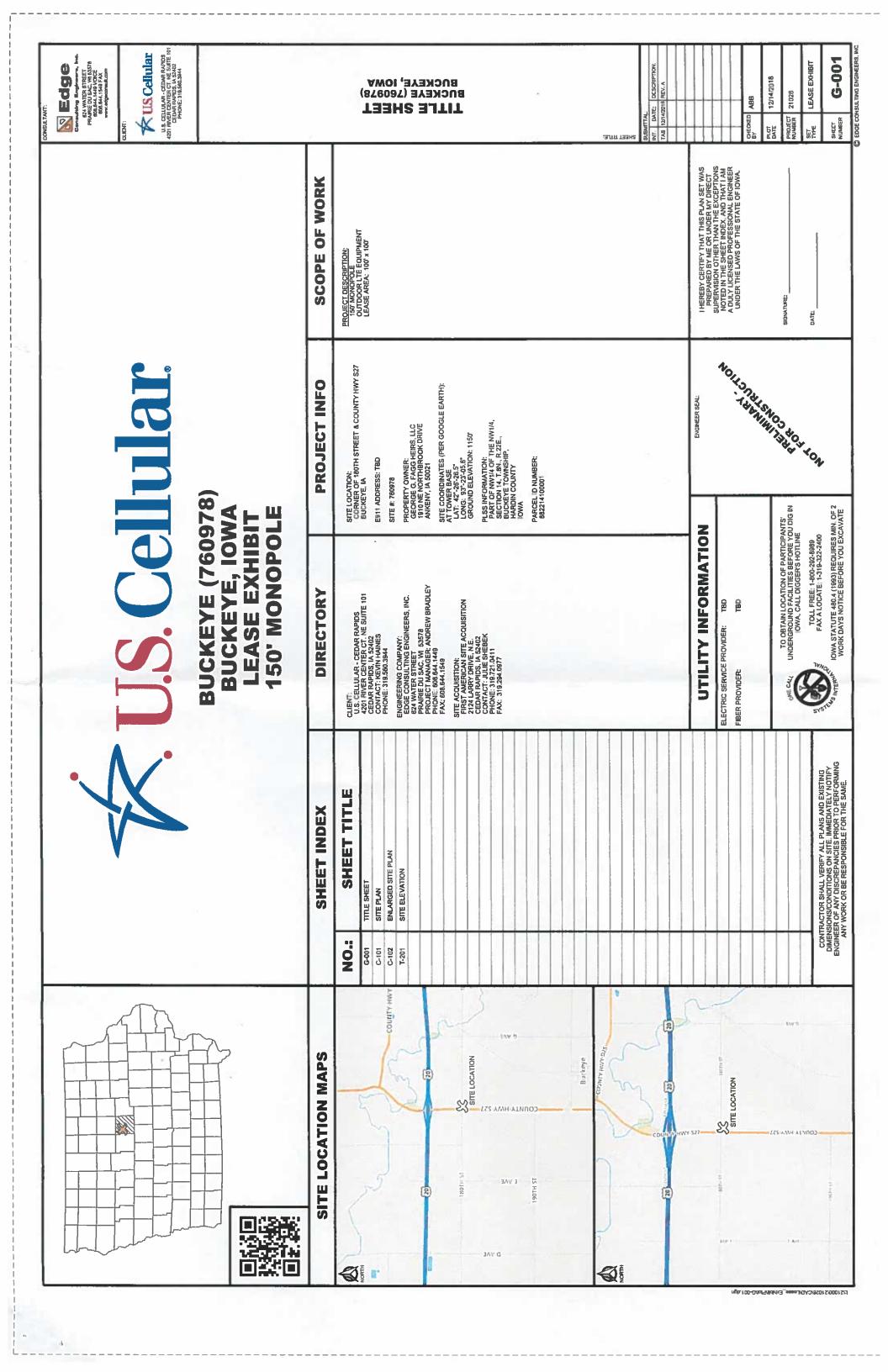
A part of the Northwest Quarter (NW1/4) of the Northwest Quarter (NW1/4) of Section Fourteen (14), Township Eighty-Eight (88) North, Range Twenty-Two (22) West of the Fifth Principal Meridian, Buckeye Township, Hardin County, Iowa containing 10,000 square feet (0.230 acres) of land and being described by:

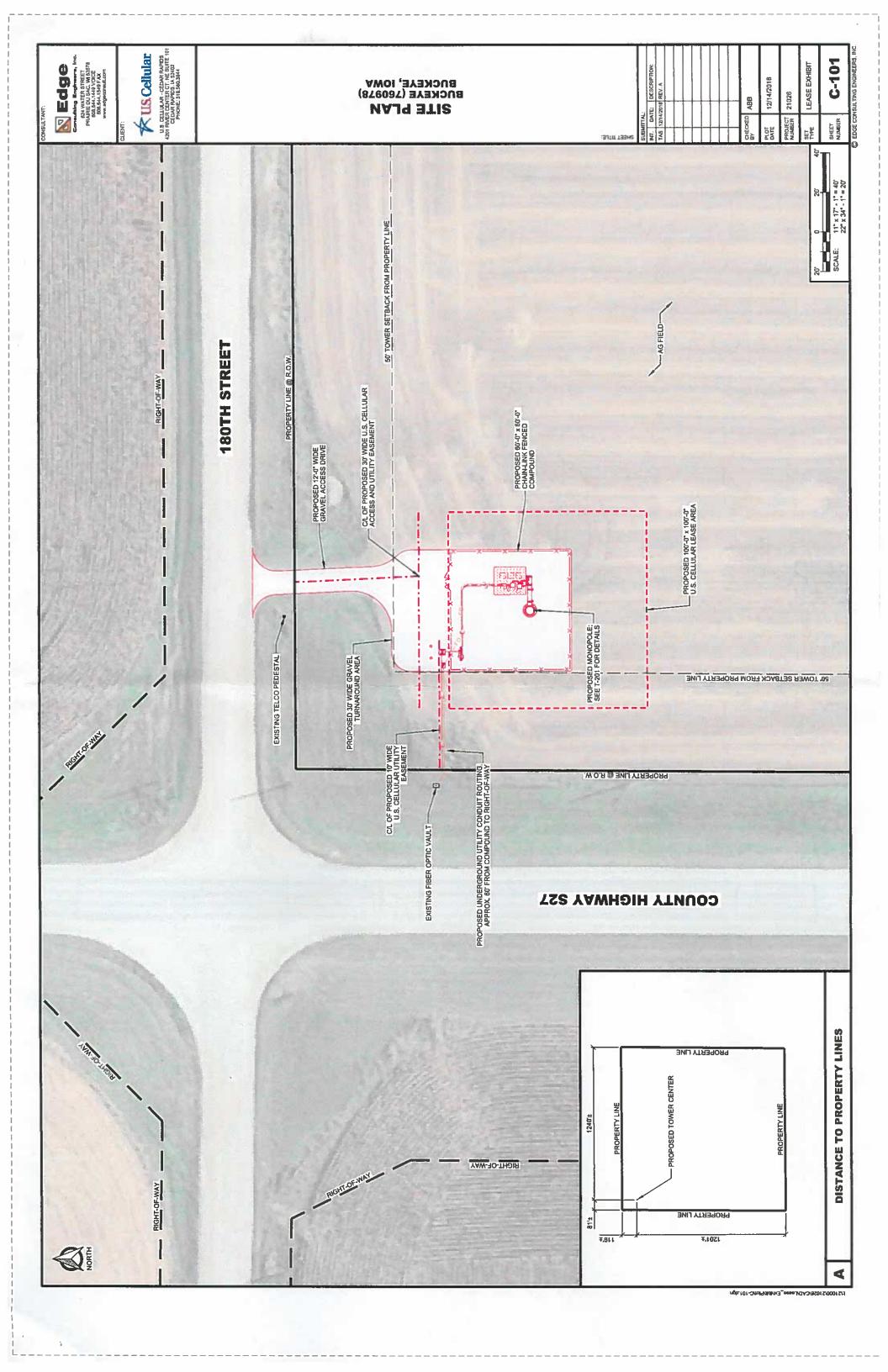
Commencing at the Northwest Corner of said Section 14; thence S00°-33'-51"W 209.72 feet along the west line of the NW1/4 of said Section 14; thence S89°-26'-09"E 93.87 feet to the point of beginning; thence N00°-13'-46"W 100.00 feet; thence N89°-46'-14"E 100.00 feet; thence S00°-13'-46"E 100.00 feet; thence S89°-46'-14"W 100.00 feet to the point of beginning, being subject to any and all easements and restrictions of record.

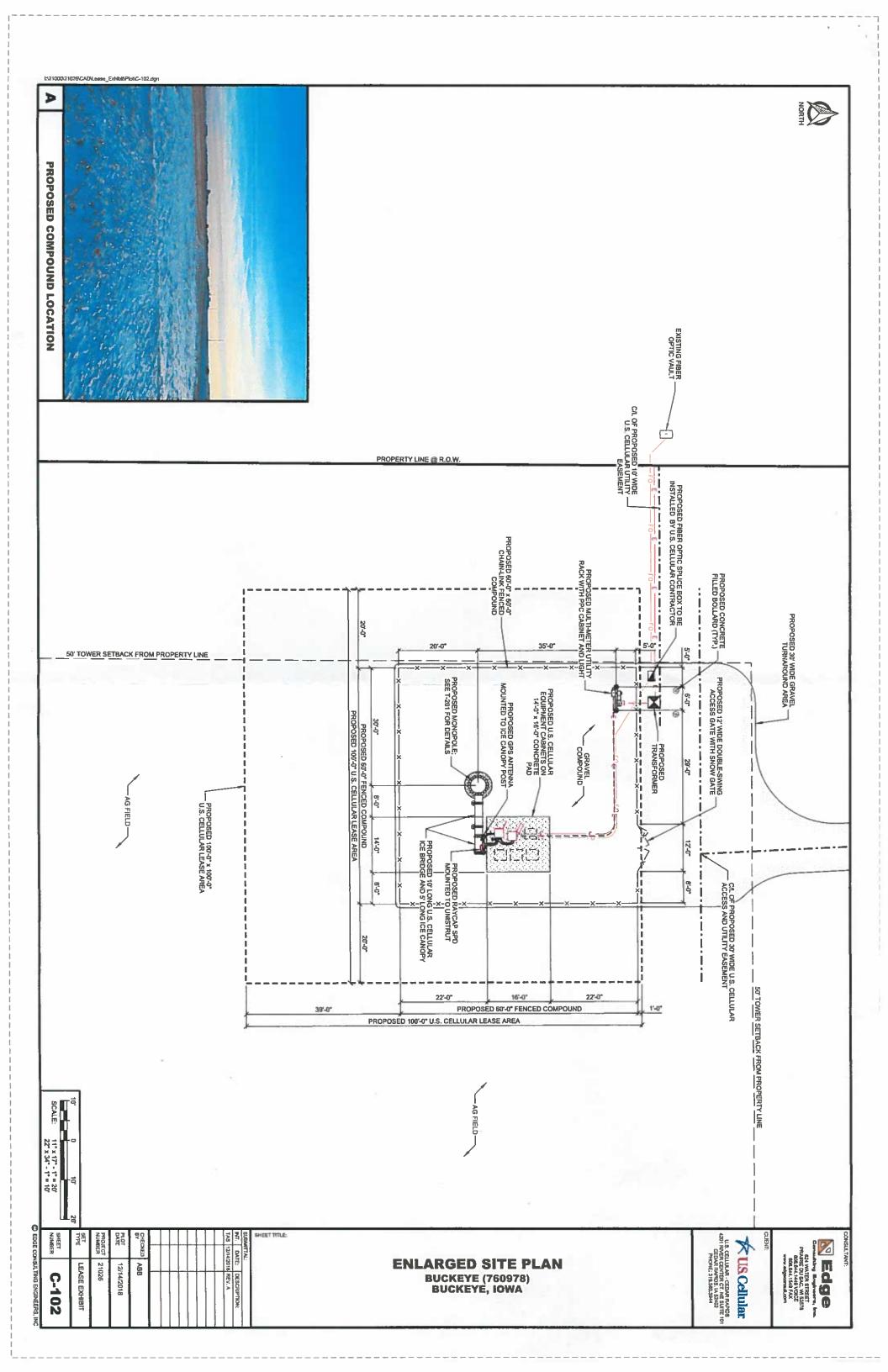
### 30' WIDE ACCESS & UTILITY EASEMENT

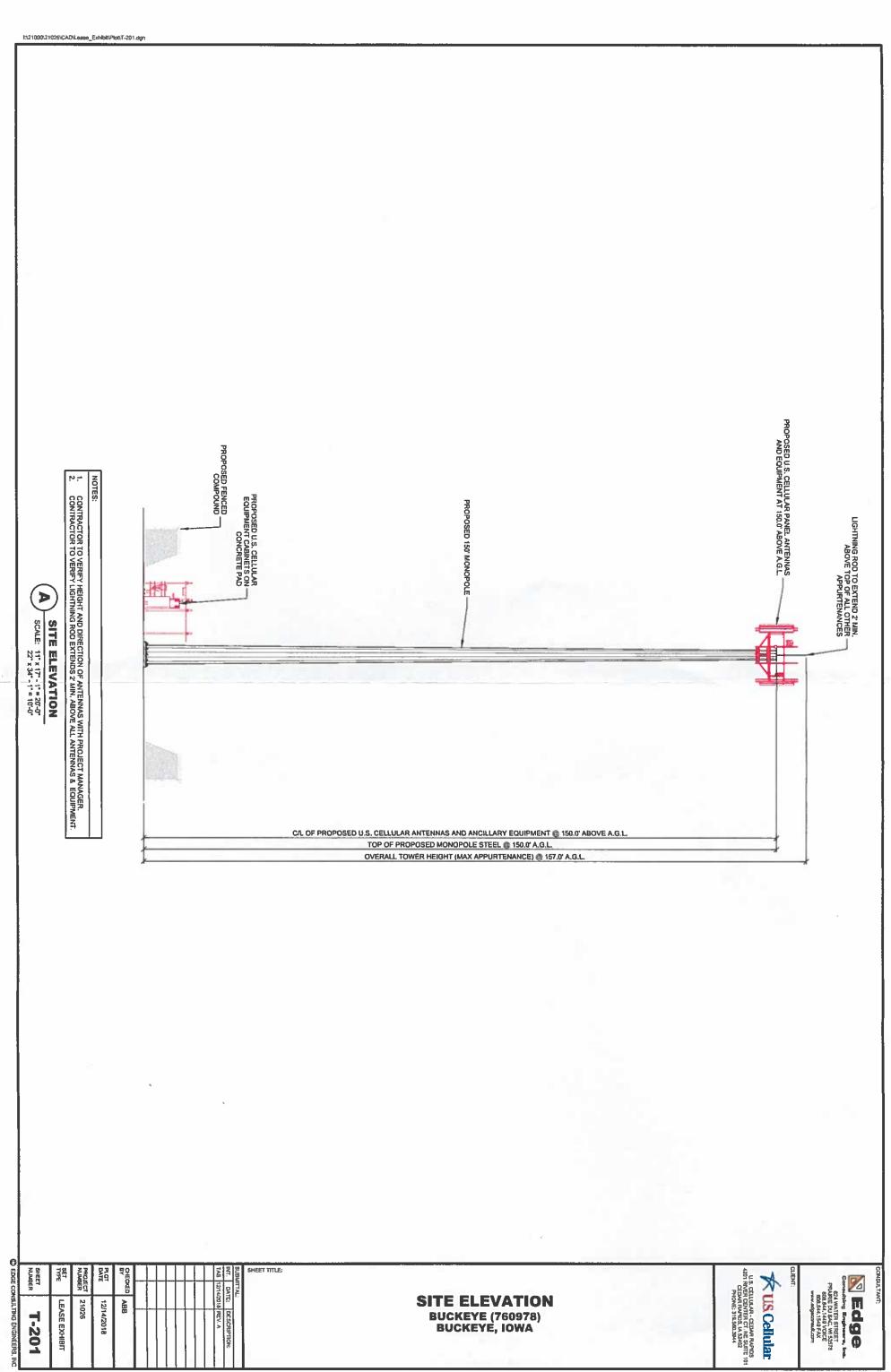
A part of the Northwest Quarter (NW1/4) of the Northwest Quarter (NW1/4) of Section Fourteen (14), Township Eighty-Eight (88) North, Range Twenty-Two (22) West of the Fifth Principal Meridian, Buckeye Township, Hardin County, Iowa containing 5,140 square feet (0.118 acres) of land and being described by:

Commencing at the Northwest Corner of said Section 14; thence S00°-33'-51"W 209.72 feet along the west line of the NW1/4 of said Section 14; thence S89°-26'-09"E 93.87 feet; thence N00°-13'-46"W 100.00 feet to the point of beginning; thence S89°-46'-14"W 30.61 feet to a point on the east line of County Highway S27; thence N00°-19'-01"E 10.53 feet along said east line of County Highway S27; thence N48°-51'-44"E 29.74 feet along said east line of County Highway S27; thence N89°-46'-14"E 68.26 feet; thence N03°-42'-21"W 48.09 feet to a point on the south line of 180<sup>th</sup> Street; thence N89°-46'-14"E 30.06 feet along said south line of 180<sup>th</sup> Street; thence S03°-42'-21"E 48.09 feet; thence N89°-46'-14"E 9.73 feet; thence S00°-13'-46"E 30.00 feet; thence S89°-46'-14"W 100.00 feet to the point of beginning, being subject to any and all easements and restrictions of record.









Commanding Engineers, Inc.
Commanding Engineers,